

# Meeting Agenda

- 1. Introduction (10 min)
- 2. Equestrian Facility Discussion (20 min)
- 3. Dog Park Discussion (20 min)
- Community Garden Discussion (20 min)
- 5. Closing Remarks & General Discussion (20 min)





# **Project Overview & Background**

- Phelan / Piñon Hills community wide Parks Master Plan completed in 2018.
- Phelan / Piñon Hills Community Services
  District (PPHCSD) recently purchased
  land for expansion of the existing
  community park and for a civic center.
- Hired project architect and engineer for civic center site. Added KTUA for assistance on civic center and to consult on design for community park in May 2020.

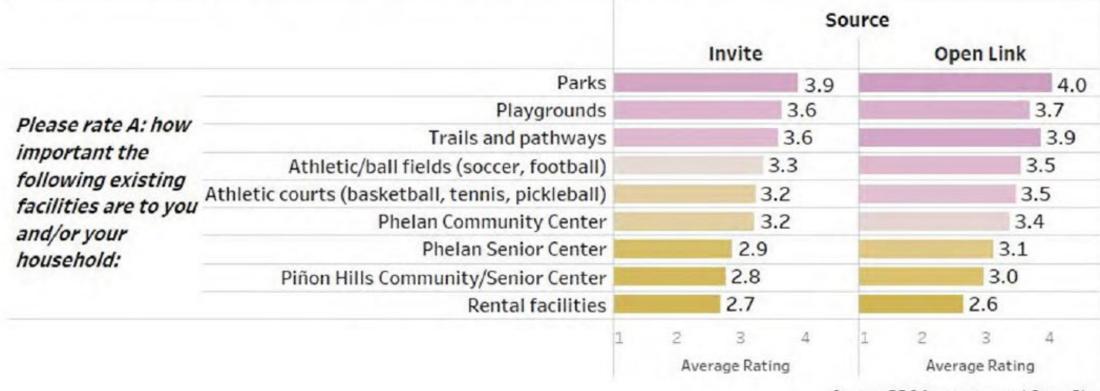


# **Prop 68 Grant Funding**

- Last round of the statewide Prop 68 grants (around 400 million dedicated to parks throughout California)
- Park qualifies for this grant given the lack of parkland in the area
- Considering this is an expansion of parkland, we don't get the full points for a new park
- Major selection criteria includes
  - Project Location
  - Community Engagement
  - Operation and Maintenance Considerations
  - Summary About Project Needs, Benefits, & Readiness

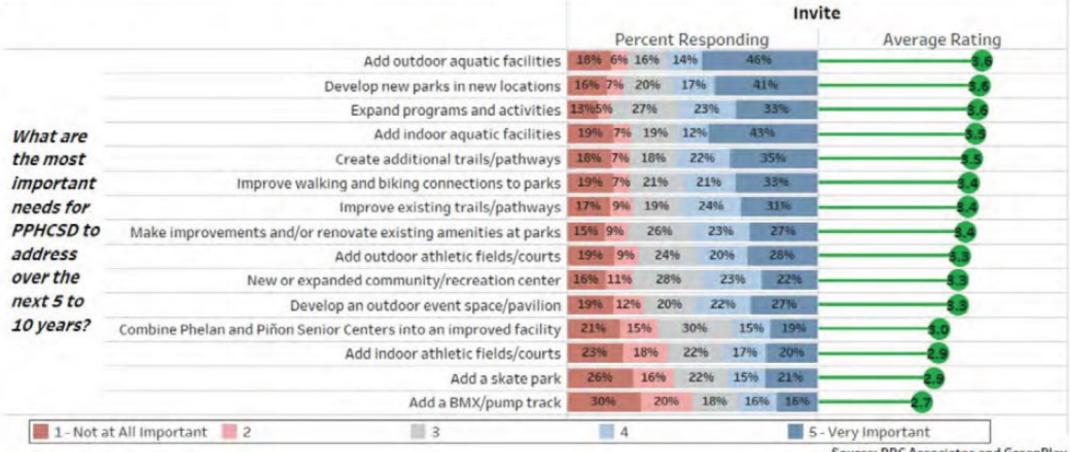
PR	OJECT SELECTION CRITERIA	MAX POINT VALUE
PR	OJECT LOCATION	
1.	Critical Lack of PARK SPACE	15
2.	Significant Poverty	16
3.	Type of Project	10
COMMUNITY ENGAGEMENT		
4.	Community Based Planning	18
5.	Employment or Volunteer Opportunities	6
6.	Partnerships or Committed Funding	3
OP	ERATION AND MAINTENANCE CONSIDERATIONS	
7.	Environmental Design	7
8.	Public Use Fees and Hours of Operation	5
SUMMARY ABOUT PROJECT NEED, BENEFITS, AND READINESS		
9.	Community CHALLENGES, Project Benefits and Readiness	20
MA	XIMUM SCORE	100

#### PPHCSD Master Plan Survey | Importance of Facilities

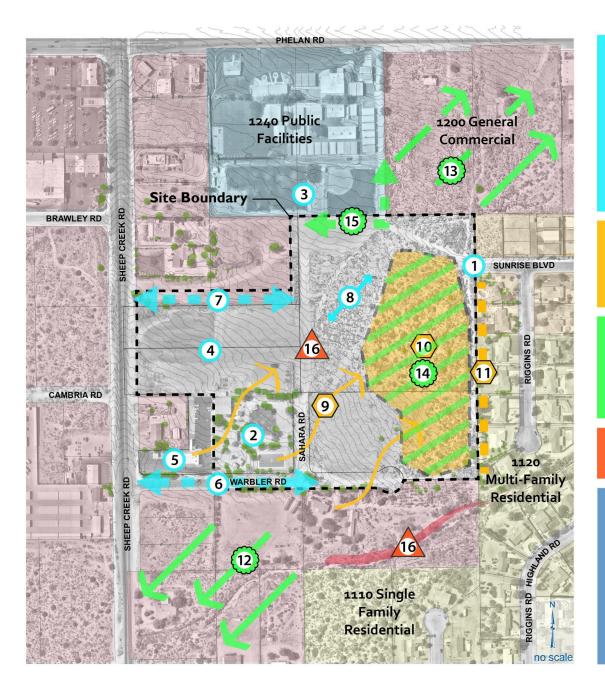


Source: RRC Associates and GreenPlay

#### PPHCSD Master Plan Survey | Future Facilities and Programs



Source: RRC Associates and GreenPlay



#### **Opportunities**

- I. Connection to neighborhood
- 2. Existing park with infrastructure to use and connect into park
- 3. Possible future connections to elementry school
- 4. Flat/Graded area that connects to Sheep Creek Rd.
- 5. Connection to existing community center
- 6. Connections through Warbler Rd.
- 7. Possible connections from Sheep Creek Rd.
- 8. Gentle slope on site which could be used for views and to allow for directional drainage

#### **Constraints**

- 9. Strong winds from the southwest
- 10. Joshue Tree grove (speciman plants over 10 in one area)
- 11. Adjacent homes along this edge requiring a buffer

#### **Assets**

- 12. Views to mountains
- 13. Views to valley
- 14. Existing native vegetation
- 15. Circulation outside of site from existing elementry school parking lot

#### Liabilities

16. 100 Year floodplain, improper drainage (flash floods) and possible poor soil conditions

#### **Definitions for L.O.C.A.L. elements:**

Opportunity: Something that does not currently exist but an opportunity to add

based on site conditions does exist.

Constraint: Something that exists but can't be changed.

Asset: Something that exists that should be protected or enhanced.

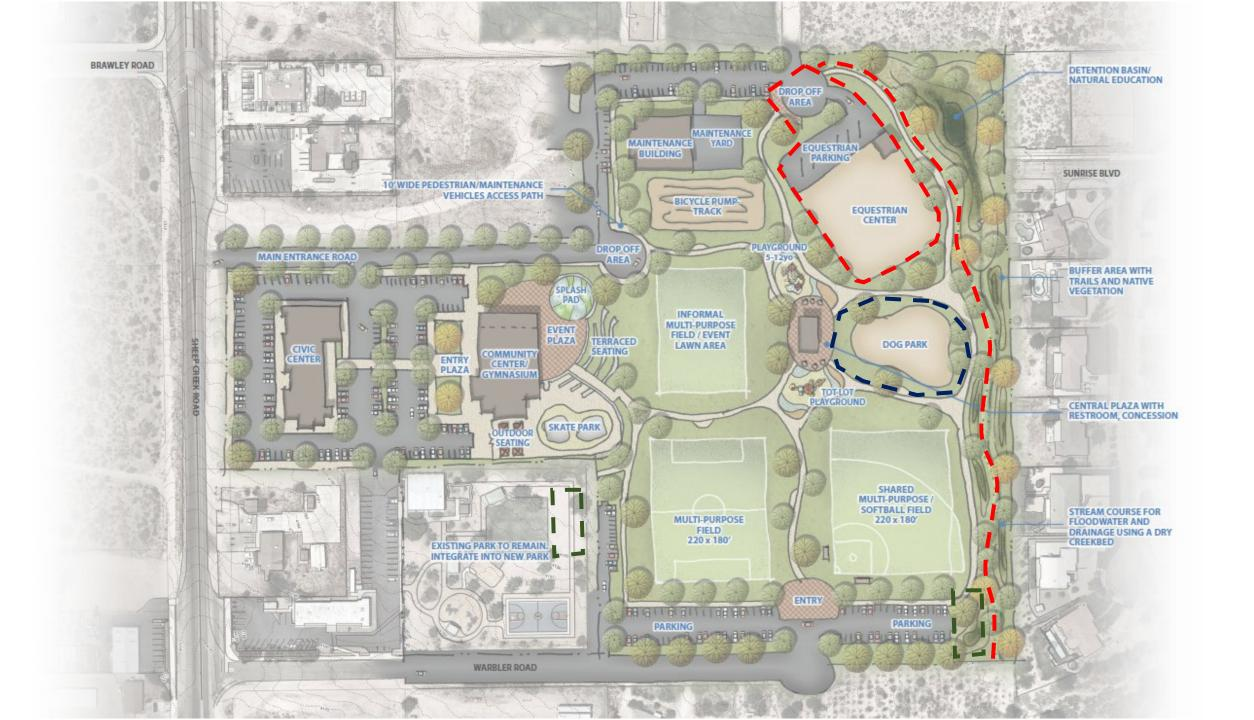
Liability: A condition on site that is negative and should be changed.



PHELAN COMMUNITY PARK

PROGRAMMATIC SELECTED STUDIES CONCEPT







#### **Area Overview**

- Approx. 43K Sq. Ft.
- Located at northeast corner of site
- Includes equestrian parking area





**OUTDOOR RIDING ARENA** 



TRAILS LEADING TO FACILITY



**COVERED SEATING** 



ROUND PENS & CORRALS





# PHELAN COMMUNITY PARK

#### **EQUESTRIAN AREA OPTIONS**

Please explain your experience with equestrian activities, interests, use levels or advocacy?

Would you say that there are large or very limited number of equestrian trails, riding facilities or special amenities in and around Phelan / Pinon Hills for equestrian users to take advantage of?

What are the closest riding areas to the park study area for riding trails?

Do you think there is a need to connect with local trails around the park that exist or could be made to exist?

Is the short riding distance (within a looped system of the park) even worth considering for equestrian uses or is the staging and loading / unloading not worth the effort? If the arena were there, is there any benefit to short walking / riding areas in support of the arena?

What specific equestrian uses would you see as part of the program. English Riding, Western Riding, Rodeo, Team Sports, Dressage, Jumping, Driving, Barrel Racing, Horsemanship, Polo or other?

How well do you feel these facilities would be used based on your understanding of demand?

What type of parking / staging area is essential?

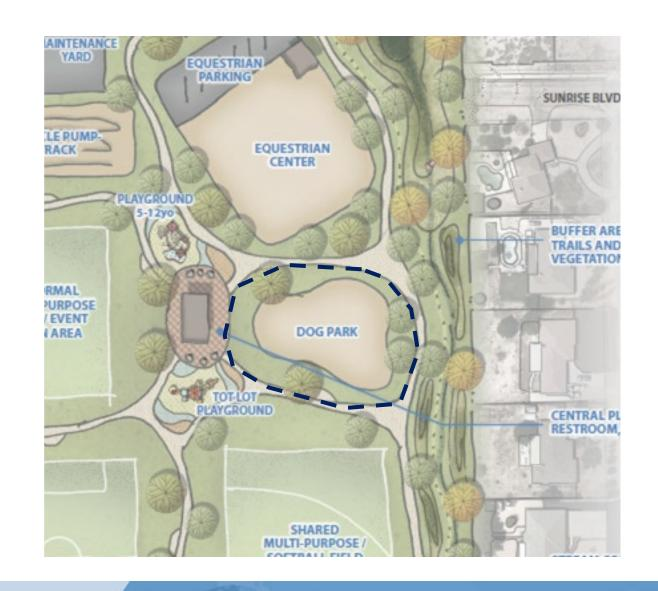
What is the minimum size of the arena, pens, staging and parking area is needed?

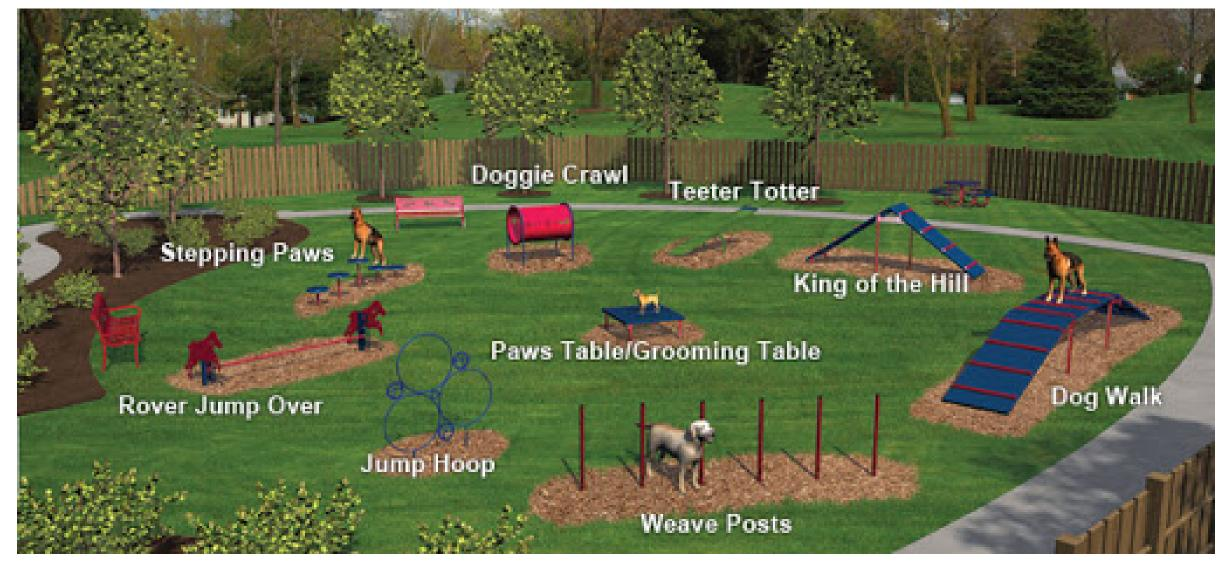
How much are you willing to support the inclusion of this facility in this park and do you think there is a following that would support this?



#### **Area Overview**

- Approx. 13.5k Sq. Ft.
- Located centrally within the park towards the back eastern edge
- Existing Joshua tree location





**DOG PARK ELEMENTS** 

PHELAN COMMUNITY PARK

DOG PARK AREA OPTIONS

Do you currently walk your dog in any dog specific area around the community?

Should there be a fenced in / leash free dog use area in the park?

Should there be a non-fenced in leash free use allowed in the park at all?

What regulations on dog use in the park do you think would be acceptable to the general public?

What amenities are needed to help make the use of a dog leash free area feasible, safe, clean and comfortable? Would a DG surface be acceptable? Or how important is turf?

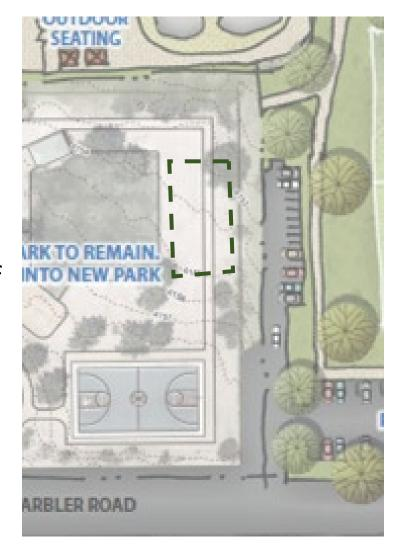
Is there a need for both a small dog / big dog area, or to allow for more timed pets to be isolated from the more aggressive or expressive dogs?

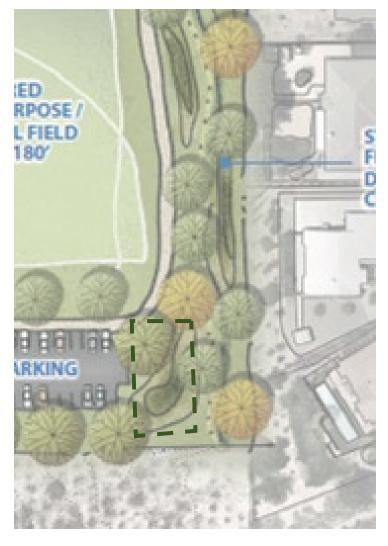
Are there local groups that would provide maintenance and monitoring of the dog park, including minor repairs / renovation of areas by volunteers?



#### **Area Overview**

- Approx. 3k Sq. Ft.
- 2 options that are being explored.
  - Near southeast corner of site near parking lot
  - Near existing park lawn















PHELAN COMMUNITY PARK

COMMUNITY GARDEN

Do you know of any community gardens, botanical gardens, native gardens in the valley area such as in Hesperia, Victorville, Apple Valley, etc.?

Are there any clubs that you know of that would support the running of a community garden? If not now, could they be formed?

How important would it be to you to preserve some portion of the native vegetation, including other native high desert plants, in part of the park?

Should trails through or around these areas only be natural surface (soil, decomposed granite, sand, gravel, etc.) or can they be asphalt or concrete as well? Is it worth doing colored concrete or exposed aggregate or other treatments to make these paths look more in context with the natural surroundings?

How important should it be to have ADA access through all of these trail areas, or just some portion of it?

Is it better to have some of the main loops of walkways running through the park, come through these potential gardens, or should they be separate from these garden areas?

Would a community garden be maintained by the community, is there enough of a volunteer base to make this happen?

Would it be acceptable to have a botanical garden that included other plants than just those found in the immediate local habitat of the high desert, but that are native to California at least?



# Online Survey


#### 2. Adventure Sports

Please indicate your priority, however, please do not select the same priority for all.

	Low	Medium	High
Pump Track (bmx / mtn. bike circular track)	•		0
Skatepark	0	0	0
Playground 2-5 years old			0
Playground 5-12 years old	0		0

## Next Steps – Team Schedule

- Community Workshop #1
- Community Stakeholder Meetings
- Community Workshop #2
  - Final Program Summary
  - Pre-Final Site Plan
  - Area Enlargements
- Community Workshop #3
  - Final Materials & Amenities
  - Cost Prioritization & Phasing
  - Prop 68 Areas / Facilities
- Community Workshop #4 / Board Hearing



# **Questions & Comments**